

# **Built Environment**

# **TRANSPORTATION**

May 26, 2021



- The City of Orlando joined the AARP Network of Age-Friendly Communities in 2019
- Joining this network is a strong commitment to making Orlando inviting to aging populations

According to the American Communities Survey 2017 20% of Orlando's population is age 50+

This age group requires transportation options according to their specific mobility needs







# Built Environment – Transportation Survey Results

## **How Do You Get Around Orlando?**

- Drive
- SunRail
- Transportation Network Companies (Uber/Lyft)
- LYNX/LYMMO
- Bicycle
- (Other)






## The Ultimate Interstate 4



I-4 is getting a muchneeded makeover.


A \$2.3 billion makeover.





- 56% of the survey respondents still drive themselves around
- When Ultimate I-4 is complete in 2022, express lanes will provide new mobility options for all drivers
- First highway to include advance traffic management technology for travel time reliability





Somebody else drives:

(Transit services, Transportation Network Companies)

You drive:

(Renting Cars, Buses, Bikes, Scooters)

# **Mobility services in Orlando are blooming!**



For those who may be unwilling to drive in heavy traffic, **SunRail** service provides an alternative to get to downtown easily.

- 13% of survey respondents currently use the SunRail service
- Easy and affordable alternative to driving
- Service operates Monday Friday over 49 miles
- 16 stations in Volusia, Seminole, Orange & Osceola Counties
- Seniors 65+ qualify for 50% SunRail tickets discount









# Mobility services in Orlando are growing!



Orlando features a **free downtown** bus service **(LYMMO)** that shuttles passengers around downtown, stopping at:

- Downtown senior high-rise residential buildings
- Public library
- Grocery stores
- Banks
- Orange County Courthouse
- Post office
- Dr. Phillips Performing Arts Center
- Sporting arenas
- Many more local destinations

**5%** of the survey respondents use LYMMO or LYNX buses.

Seniors 65+ qualify for 50% bus tickets discount





# **Mobility services in Orlando**



The **Move Nona** autonomous vehicle program launched in September 2019 with an inaugural route connecting neighborhoods to the commercial district in **Lake Nona**.

The service currently **runs seven days a week**, providing mobility access to various parts of the community.

A total of **four routes are currently in service**, paving the way for one of the largest autonomous fleets in the world within a single community.





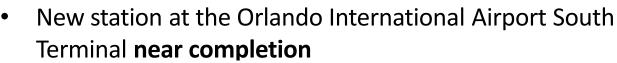


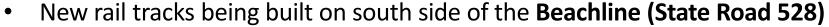


# **Mobility services in/out Orlando**



The **BrightLine** is a new intercity rail service that will connect the Orlando International Airport with Miami, Fort Lauderdale, West Palm Beach and Tampa.





• Orlando-Miami service expected to open by **2022** 










The City of Orlando is improving "walkability" / "bikeability" by completing the Orlando Urban Trail






# WE ARE ALL PEDESTRIANS

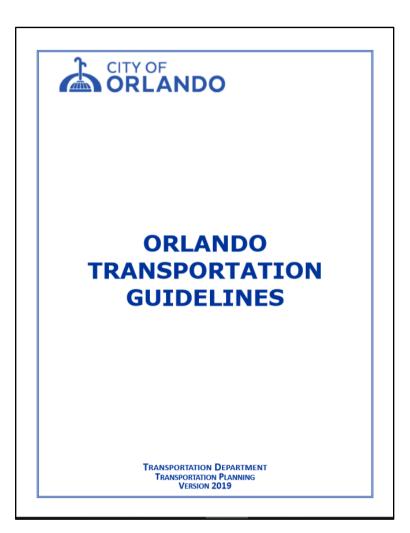



# **Complete Streets**

- Principles consistent with Smart Growth America's National Complete Streets Coalition
- Ensure that streets meet the needs of all users
- Vision for how and why the community wants to "complete" its streets
- Complement and add value to the community
- All users defined: pedestrians, bicyclists, drivers and passengers of all ages and abilities
- Encourage connectivity for a comprehensive, integrated network for all travel modes
- Applicable to all transportation projects
- Encourage best design criteria while recognizing flexibility in balancing user needs
- Establish performance standards with measurable outcomes
- Streets for everyone
- Designed and operated to enable safe access for all users
- Users able to safely travel along and across, regardless of travel modes



The Orlando Transportation Guidelines is a strong commitment to improve mobility for aging communities





#### **Table of Contents**

PART 1 - Transportation Policies and Planning	
Chapter 1A - Manual Fundamentals	1.1
Section 1A.1 - Core Principles	1.2
Chapter 1B - Corridor Planning	1.3
Section 1B.1 - Land Use and Transportation Evolution.	1.4
Section 1B.2 - Functional Classification	1.5
Section 1B.3 - Land Use Context Classification	1.6
Section 1B.4 - Access Management.	1.7
Section 18.5 - Designing the Corridor	1.8
Section 1B.6 - Transportation Impact Analysis Methodology	1.10
Section 1B.7 - Additional Corridor Layers	1.12
Section 1B.8 - Primary Pedestrian Corridors and Urban Villages	1.13
Section 1B.9 - Facilities for Fire and Emergency Services	1.16
Section 1B.10 - Mobile Vending	1.17
Section 1B.11 - Non-Motorized Uses	1.17
Section 1B.12 - Age-Friendly Communitites	1.18
PART 2 - Corridor Elements	
Chapter 2A - Complete Streets	2.1
Chapter 2B - Streetside	2.2
Section 2B.1 - Sidewalk Zones	2.2
Section 2B.2 - Preferred Widths	2.3
Section 2B.3 - Elements for Stimulating Sidewalks	2.4
Section 2B.4 - Sidewalk Materials	2.5
Section 2B.5 - Street Trees.	2.6
Section 2B.6 - Stormwater Management Systems.	2.7
Section 2B.7 - Wayfinding and Street Furnishings (Street Signs, Public Seating, Ballards, Bicycle Parking)	2.8
Section 28.8 - Transit Amenities	2.12
Section 2B.9 - Street Lights	2.15
Section 2B.11 - Electric Vehicle Charging Stations	2.17
	2.17
Chapter 2C - Traveled Way	2.18
Section 2C.1 - Safe Speeds.	2.18
Section 2C.2 - Minimum Lane Widths	2.19
Section 2C.3 - Design Features that Reduce Operating Speeds	2.20
Section 2C.4 - Travel Lanes	2.22
Section 2C.5 - Heavy Vehicles and Transit Routes	2.23
Section 2C.6 - Transit Lanes	2.24
Section 2C.7 - Bicycle Facilities	2.26
Section 2C.8 - Accessible Parking	2.29
Section 2C.9 - Two-Wheels Parking	2.30
Section 2C.10 - Shared Parking (Bike Share and Car Share Programs)	2.31
Section 2C.11 - Freight Zones	2.32
PART 3 - Intersection Elements	
Chapter 3A - Streetside Corners	3.1
Section 3A.1 - Corners and Curb Radii	3.1
Section 3A.2 - Curb Ramps	3.2
Section 3A.3 - Curb Extensions	3.2
Section 3A.4 - Reclaiming Space at Intersections	3.3
Chapter 3B - Intersection Area	3.4
Section 3B.1 - Intersection Geometry	3.4
Section 3B.2 - Crossing Islands.	3.5
Section 3B.2 - Crossing Islands Section 3B.3 - Raised Crossings and Intersections.	3.5
Section 3B.4 - Neighborhood Traffic Circles	3.7
Section 3B.5 - Crosswalk Design / Styles	3.8
Section 3B.6 - Bicycle Crossing	3.8 3.9
Section 3B.7 - Guidelines for Crosswalk Installation	3.10
Section 3B.8 - Signalized Intersections	3.13
Section 3B.9 - Transit Accommodations at Intersections	3.16
Section 3B.10 - Bicycle Accommodations at Intersections	3.18

Orlando Transportation Guidelines | Table of Contents

Users able to safely travel along

and

across, regardless of travel modes



#### Chapter 2B - Streetside

Sidewalks are one of the most vibrant and active sections of the overall corridor Streetside, since:

- · Play a critical role in the character, function, enjoyment and accessibility of neighborhoods throughout the city.
- The function and design of sidewalks significantly impact the character of the street.
- They extend from curb to building face or to property lines.
- Are the place typically reserved for pedestrians, but they also accommodate street trees, stormwater, street lights, bicycle racks, and transit stops.
- Are a place of transition and economic exchange as restaurants engage the public space and retailers attract people to their windows and shops.

**Furniture Zone** 

Pedestrian Clear Zone Frontage Zone





New developments in Baldwin Park, SODO (SOuth of DOwntown), Creative Village and the Packing District all emphasize pedestrian and bike friendly facilities where residents can live, work, learn and play

















Orlando's Vision Zero MISSION is to eliminate traffic deaths and serious injuries within the City by 2040.





Vision Zero starts with the ethical belief that everyone has the right to move safely in their communities, and that system designers and policy makers share the responsibility to ensure safe systems for travel.

#### TRADITIONAL APPROACH

Traffic deaths are INEVITABLE

**PERFECT** human behavior

**Prevent COLLISIONS** 

**INDIVIDUAL** responsibility

Saving lives is **EXPENSIVE** 

#### **VISION ZERO**

Traffic deaths are PREVENTABLE

Integrate **HUMAN FAILING** in approach

Prevent FATAL AND SEVERE CRASHES

**SYSTEMS** approach

VS

Saving lives is NOT EXPENSIVE





#### **Orlando's Vision Zero Goals**



Adopt a safe systems approach in roadway design, operation and maintenance



Increase everyone's understanding of the leading causes of crashes resulting in fatalities and serious injuries



Support law enforcement efforts to eliminate behaviors leading to fatal and serious injury crashes



Demonstrate continuous progress toward Vision Zero



Improve access and travel time to Level 1 Trauma Center and other hospitals

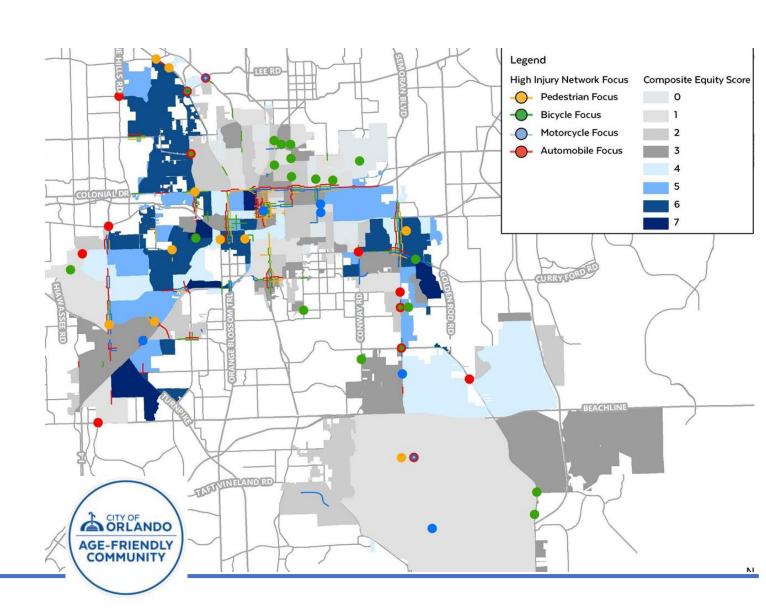


Prioritize investments and programs in communities of concern




# Data based approach to promote equitable safe transportation for all people in the city

- 1. Percentage of population below poverty level
- 2. Percentage of minority population
- 3. Percentage of zero-vehicle households
- 4. Percentage of population age 65 or above
- 5. Percentage of population 18 years old or below
- 6. Percentage of means of transportation to work other than personal motor vehicle
- 7. Percentage of population with limited English proficiency (LEP)



## **Trends and Conditions**

Percent of crashes with injury by mode





41.8% of all crashes occur in the afternoon



**23.1%** of all crashes occur under dark skies on lighted roads



**84.6%** of crashes occur at intersections



# Hit by a vehicle traveling at:







5 out of 10 pedestrians survive







# **City Safety Projects**

- Bumby Path Green Trail Crossings
- Crosswalks/Rectangular Rapid Flashing Beacons (RRFBs)
  - Mercy Drive Raised Crosswalks
  - Virginia Drive Raised Crosswalks and Green Trail Crossings
- Roundabout Feasibility Study
- Driver Speed Feedback Signs
- Streetlights

Funded through Orlando STOPS







#### **Gustavo Castro**

Transportation Planning Projects Coordinator
Transportation Department
City of Orlando

Gustavo.Castro@Orlando.gov



#### **Laura Hardwicke**

Vision Zero Project Manager
Transportation Department
City of Orlando

Laura.Hardwicke@Orlando.gov

# **Thank You!**